
Aumb. 67.



THE

NEW ZEALAND GAZETTE.

Published by Authority.

WELLINGTON, THURSDAY, JUNE 5, 1884.

Defining the Middle Line of Further Portion of the Otago Central Railway (Nenthorn Contract).

WM. F. DRUMMOND JERVOIS, (L.S.) Governor. A PROCLAMATION.

A PROCLAMATION. WHEREAS the Otago Central Railway is one of the railways specified in the First Schedule to "The Public Works Act, 1879," and which Act is, in the seventh section thereof, declared to be a special Act authorizing the construction of such railway; and such railway is unfinished, and it has been determined to construct and maintain a further portion of the same:

further portion of the same : Now, therefore, I, William Francis Drummond Jervois, the Governor of the Colony of New Zealand, in exercise and pursuance of the powers and authorities conferred on me by the aforesaid section seven of "The Public Works Act, 1879," and by sections one hundred and twenty-nine and one hundred and thirty of "The Public Works Act, 1882," and in exercise of every other power and authority in anywise enabling me in that behalf, do hereby proclaim and declare that the middle line of the said further portion of the said railway shall be as defined and set forth in the Schedule hereto. hereto.

SCHEDULE.

SCHEDULE. Commencess of a second seco

Given under the hand of His Excellency Sir William Francis Drummond Jervois, Lieutenant-General in Her Majesty's Army, Knight Grand Cross of the Most Distinguished Order of Saint Michael and Saint George, Companion of the Most Honourable Order of the Bath, Governor and Commander-in-Chief in and over Her Majesty's Colony of New Zealand and its Dependencies, and Vice-Admiral of the same; and issued under the Seal of the said Colony, at the Government House, at Auck-land, this seventeenth day of May, in the year of our Lord one thousand eight hundred and eighty-four. eighty-four.

EDWIN MITCHELSON, Minister for Public Works.

GOD SAVE THE QUEEN!

Land taken for a Road in Otaki Road District, Provincial District of Wellington.

WM. F. DRUMMOND JERVOIS, (L.S.) Governor.

A PROCLAMATION.

WHEREAS the land described in the Schedule hereto is required to be taken, under "The Public Works Act, 1882," for a certain work, to wit, the construction of a road in the Otaki Road District, Provincial District of Wellington :

And whereas the Otaki Road Board has laid before the

And whereas the Otaki Road Board has laid before the Governor the memorial, accompanied by a map, and also the statutory declaration, as required by the said Act: Now, therefore, I, William Francis Drummond Jervois, the Governor of the Colony of New Zealand, in exercise and pursuance of the powers and authorities in me vested by section eleven of "The Public Works Act, 1882," and of every other power and authority in anywise enabling me in that behalf, do hereby proclaim and declare that the land described in the Schedule hereto is hereby taken for the purposes of a road; and that, from and after the day of the date hereof, the land so described shall become absolutely vested in fee-simple in Her Majesty, discharged from all mortgages, charges, claims, estates, or interests of what kind soever, for use as a road.

SCHEDULE.

ALL that piece or parcel of land containing by admeasure-ment 5 acres 1 rood 30 perches; commencing at a point where the south-western boundary of the Pahianui A Block intersects the south-eastern side of the Otaki River to Township Road. Bounded—Generally North-easterly by the Pahianui A, Pahianui B, Kaingaraki No. 7, and Kainga-

ERATUM.—In New Zealand Gazette No. 119, of the 15th November, 1883, page 1624, appointment of Trustees for the Mauku Cemetery, for "William Barber" read "Hugh Barber."

raki No. 9 Blocks, by lines 3748, 1606, and 221 links respectively; generally South-westerly by lines, 230, 1612, and 3692 links respectively; North-westerly by a line, 104<u>4</u> links, to the point of commencement. All that piece or parcel of land being portion of the Kainga-raki No. 9 Block, containing by admeasurement 1 acre and 38 perches; commencing at the most westerly corner of the said block. Bounded—North-easterly by a line, 1295 links; South-easterly by a line, 103 links; generally South-westerly by lines, 1121 and 221 links respectively, to the point of com-mencement. mencement.

mencement.
All that piece or parcel of land containing by admeasurement 1 rood 16 perches, being portion of the Kaingaraki No. 2 Block, Section No. 13; commencing at a point on its north-western boundary distant 1240 links from the northwestern angle of the said block, on a bearing of 201° 54′.
Bounded—North-easterly by a line, 346½ links; South-easterly by a line, 106½ links; South-westerly by a line, 360 links; and North-westerly by a line, 103 links, to the point of commencement. commencement.

All that piece or parcel of land containing by admeasure-ment 2 roods 16 perches, being the north-western production of the Mill Road, Otaki, westward of Rauparaha Street; commencing at the north-eastern corner of the Moutere Block. Bounded—North-easterly by the Te Awamate Block, Block. Bounded—North-easterly by the Te Awamate Block, 688.5 links; South-easterly by Rauparaha Street, 87.5 links; South-westerly by Otaki A Block, 686 links; North-westerly by the Moutere Block, 87.5 links, to the point of commencement.

The above areas and linkages being either more or less; the several parcels of land being situate in the Provincial District of Wellington, and are more particularly delineated upon the plans marked P.W.D. 11363, attached to the memorial above referred to.

Given under the hand of His Excellency Sir William Francis Drummond Jervois, Lieutenant-General in Her Majesty's Army, Knight Grand Cross of the Most Distinguished Order of Saint Michael and Saint George, Companion of the Most Honourable Order of the Bath, Governor and Commander-in-Chief in and over Her Majesty's Colony of New Zealand and its Dependencies, and Vice-Admiral of the same; and issued under the Seal of the said Colony, at the Government House, at Auck-land, this nineteenth day of May, in the year of our Lord one thousand eight hundred and eightyfour.

EDWIN MITCHELSON, Minister for Public Works.

GOD SAVE THE QUEEN !

Land taken for a Road in Upper Mahurangi Road Dis-trict, Provincial District of Auckland.

WM. F. DRUMMOND JERVOIS, (L.S.) Governor.

A PROCLAMATION.

WHEREAS the land described in the Schedule hereto is required to be taken, under "The Public Works Act, 1882," for a certain work, to wit, the construction of a road in the Upper Mahurangi Road District, Provincial District of Auckland: And whereas the Upper Mahurangi Road Board has laid before the Governor the memorial, accom-

Board has laid before the Governor the memorial, accom-panied by a map, and also the statutory declaration, as required by the said Act: Now, therefore, I, William Francis Drummond Jervois, the Governor of the Colony of New Zealand, in exercise and pursuance of the powers and authorities in me vested by section eleven of "The Public Works Act, 1882," and of every other power and authority in anywise enabling me in that behalf, do hereby proclaim and declare that the land described in the Schedule hereto is hereby taken for the pur-poses of a road; and that, from and after the day of the date hereof, the land so described shall become absolutely vested in fee-simple in Her Majesty, discharged from all mortgages, charges, claims, estates, or interests of what kind soever, for use as a road.

SCHEDULE.

ALL that piece or parcel of land containing by admeasure-ALL that piece or parcel of land containing by admeasure-ment 2 roods, being a portion of a road-line varying in width and lying along the eastern boundary of Allotment No. 138; commencing on the northern boundary of Allotment No. 138 at a distance of 85 links from its north-eastern angle. Bounded towards the North by a line, 85 links; towards the East by lines, 40 and 706 links respectively; and towards the West generally by lines, 273, 244, 176, and 59 links re-spectively, to the commencing point. All that piece or parcel of land containing by admeasure-ment 1 acre 1 rood 13 perches, being portion of a road-line

varying in width and lying along the south-eastern boundary of Allotment No. 138; commencing at the easternmost angle of Allotment No. 138. Bounded towards the South-east by a line, 1044 links; towards the North-west generally by lines,

line, 1044 links; towards the North-west generally by lines, 539, 208, 264, and 127 links respectively; and towards the North-east by a line, 244 links, to the commencing point. All that parcel of land containing by admeasurement 2 roods 17 perches, being a road-line 100 links wide traversing the south-eastern corner of Allotment No. 174; commencing on the southern boundary of Allotment No. 174 at a distance of 85 links from its south-eastern angle. Bounded towards the South-west by a line, 161 links; towards the North-west by a line, 555 links; and towards the East generally by lines, 193, 321. 184, and 40 links respectively, to the commencing 193, 321, 184, and 40 links respectively, to the commencing point

All that piece or parcel of land containing by admeasure-ment 1 acre 3 roods 24 perches, being portion of Allotment No. 94; commencing at a point in the southern boundary of

ment 1 acre 3 roods 24 perches, being portion of Allotment No. 94; commencing at a point in the southern boundary of Allotment No. 100 distant from its westernmost corner 92 links. Bounded—Northerly by a line, 103 links; South-easterly by a line, 1927 links; Southerly by a line, 111 links; North-westerly by a line to commencing point, 1851 links. All that piece or parcel of land containing by admeasure-ment 1 rood 20 perches, being portion of Allotment No. 100, Parish of Mahurangi; commencing at a point in the southern boundary of Allotment No. 100 distant from its westernmost corner 92 links. Bounded—Generally North-westerly by lines, 40, 185, and 283 links respectively; Easterly by a line, 55 links; South-easterly by a line, 400 links; Southerly by a line to commencing point, 103 links. All that piece or parcel of land containing by admeasure-ment 20 perches, being portion of Allotment No. 123, com-mencing at a point on the north-western boundary of Allot-ment No. 100 distant from its westernmost corner 280 links, Bounded—North-westerly by a line to commencing point, 283 links. All that parcel of land containing by admeasure-ment No. 100 distant from its westernmost corner 280 links, Bounded—North-westerly by a line to commencing point, 283 links. All that parcel of land containing by admeasurement 1 acre 2 roods 29 perches, and being a road-line 100 links wide traversing part of the south-western portion of Allot-ment No. 94 at a point 150 links distant from the Mahu-rangi River. Bounded towards the North-west by lines, 228 and 1526 links : towards the North-west by lines, 152

Allotment No. 94 at a point 150 links distant from the Manu-rangi River. Bounded towards the North-west by lines, 228 and 1526 links respectively; towards the North-east by a road-line, 108 links; towards the South-east by lines, 1524 links and 88 links respectively; and towards the South by a line, 153 links, to the commencing point. All that parcel of land containing by admeasurement 1 acre 8 perches, being a road-line 100 links wide traversing the west-ern part of the north-eastern portion of Allotment No. 57; com-mencing on the norther boundary of Allotment No. 57; etc.

ern part of the north-eastern portion of Allotment No. 57; com-mencing on the northern boundary of Allotment No. 57 at a distance of 150 links or thereabouts from the Mahurangi River. Bounded towards the North by a line, 153 links; towards the South-east by lines, 912 and 150 links respec-tively; towards the South by a line, 126 links; and towards the North-west by lines, 240 links and 796 links respectively, to the commencing point.

to the commencing point. All that parcel of land containing by admeasurement 2 roods 11 perches, and being a road-line 100 links wide traversing the north-western corner of the south-western portion of ing the north-western corner of the south-western portion of Allotment No. 57; commencing at the north-western angle of the south-western portion of Allotment No. 57. Bounded towards the North by a line, 126 links; towards the South-east by lines, 128, 380, and 130 links respectively; towards the West by the Mahurangi Stream; and towards the North-west by lines, 113, 360, and 25 links respectively, to the com-mencing point

west by lines, 113, 360, and 25 links respectively, to the com-mencing point. All that parcel of land containing by admeasurement 1 acre 1 rood 4 perches, being a road-line 100 links wide travers-ing the south-eastern part of the north-eastern portion of Allotment No. 93; commencing on the south-western boun-dary of the north-eastern portion of Allotment No. 93 at a distance of 112 links from the Mahurangi Stream. Bounded

dary of the north-eastern portion of Allotment No. 93 at a distance of 112 links from the Mahurangi Stream. Bounded towards the North-west by lines, 60, 446, 453, and 375 links respectively; towards the East by the Mahurangi Stream; towards the South-east by lines, 370, 437, and 406 links respectively; and towards the South-west by a line, 112 links, to the commencing point. All that parcel of land containing by admeasurement 3 roods 14 perches, being a road-line 100 links wide tra-versing the eastern part of the south-western portion of Allotment No. 93; commencing on the north-eastern boun-dary of the south-western portion of Allotment No. 93 at a distance of 112 links from the Mahurangi Stream. Bounded towards the North by a line, 112 links; towards the East by a line, 150 and 685 links respectively; towards the South by a line, 1685 links; and towards the West by lines, 716 and 125 links respectively, to the commencing point. All that parcel of land containing by admeasurement 2 acres and 15 perches, being a road-line 100 links wide lying along part of the north-eastern boundary of Section No. 92, and being a portion of that section; commencing at the north-eastern angle of Allotment No. 92. Bounded towards the North by a line, 2200 links; towards the West by a line,

Ì

l

100 links; towards the South by a line, 2070 links; and towards the East by the Mahurangi Stream to the commencing point. Be all the a

Be all the aforesaid linkages more or less; and the several parcels of land being situate in the Parish of Upper Mahurangi Highway District, Provincial District of Auck-land, and are more particularly delineated upon the plans marked P.W.D. 11228, attached to the memorial above referred to.

to. Given under the hand of His Excellency Sir William Francis Drummond Jervois, Lieutenant-General in Her Majesty's Army, Knight Grand Cross of the Most Distinguished Order of Saint Michael and Saint George, Companion of the Most Honourable Order of the Bath, Governor and Commander-in-Chief in and over Her Majesty's Colony of New Zealand and its Dependencies, and Vice-Admiral of the same; and issued under the Seal of the said Colony, at the Government House, at Auckland, this nineteenth day of May. in the year of our this nineteenth day of May, in the year of our Lord one thousand eight hundred and eightyfour.

EDWIN MITCHELSON, Minister for Public Works.

GOD SAVE THE QUEEN !

Notice under "The Native Land Laws Amendment Act, 1883."

WM. F. DRUMMOND JERVOIS, (L.S.)

Governor. A PROCLAMATION.

WHEREAS the land described in the Schedule hereto is vested in a certain aboriginal native of New Zea-land, subject to certain restrictions on the alienation of such land, and application has been made for the removal of such restrictions

It is hereby notified that it is the intention of His Excel-lency the Governor, immediately after the expiration of sixty days from the publication of this notice in the *Gazette* and in the *Kahiti*, to remove the said restrictions on the aliena-tion of the said land.

Given under the hand of His Excellency Sir William en under the hand of His Excellency Sir William Francis Drummond Jervois, Lieutenant-General in Her Majesty's Army, Knight Grand Cross of the Most Distinguished Order of Saint Michael and Saint George, Companion of the Most Honour-able Order of the Bath, Governor and Commander-in-Chief in and over Her Majesty's Colony of New Zealand and its Dependencies, and Vice-Admiral of the same; and issued under the Seal of the said Colony, at the Government House, at Wel-lington, this thirtieth day of May, in the year of our Lord one thousand eight hundred and eighty-four. four.

JOHN BRYCE, Minister for Native Affairs.

GOD SAVE THE QUEEN!

SCHEDULE.

ALL that piece of land containing 407 acres 2 roods 31 perches, more or less, being Section No. 412 on the plan of Block XI., in the Wairoa Survey District, in the Provincial District of Wellington.

Notice under "The Native Land Laws Amendment Act, 1883.'

WM. F. DRUMMOND JERVOIS, (L.S.)

Governor.

A PROCLAMATION.

WHEREAS the land described in the Schedule hereto is vested in a certain aboriginal native of New Zealand, subject to certain restrictions on the alienation of such land, and application has been made for the removal of such restrictions

It is hereby notified that it is the intention of His Excel-lency the Governor, immediately after the expiration of sixty days from the publication of this notice in the *Gazette* and in the *Kahiti*, to remove the said restrictions on the alienation of the said land.

Given under the hand of His Excellency Sir William Francis Drummond Jervois, Lieutenant-General in Her Majesty's Army, Knight Grand Cross of the Most Distinguished Order of Saint Michael and Saint George, Companion of the Most Honourable Order of the Bath, Governor and Commander-in-Chief in and over Her Majesty's Column Karland and its Demondersing ord Colony of New Zealand and its Dependencies, and Vice-Admiral of the same; and issued under the Seal of the said Colony, at the Government House, at Wellington, this thirtieth day of May, in the year of our Lord one thousand eight hundred and eighty four.

JOHN BRYCE, Minister for Native Affairs.

GOD SAVE THE QUEEN!

SCHEDULE.

ALL that piece of land situated in the Parish of Waiotahi, containing 20 acres, more or less, being Allotment No. 75, and being the whole of the land comprised in Vol. xviii., folio 143, of the Register-book.

Notice under "The Native Land Laws Amendment Act, 1883."

WM. F. DRUMMOND JERVOIS, (L.S.)

Governor. A PROCLAMATION.

WHEREAS the lands described in the Schedule hereto W are vested in certain aboriginal natives of New Zea-land, subject to certain restrictions on the alienation of such land, and application has been made for the removal of such restrictions: It is hereby notified that it is the intention of His Excel-

lency the Governor, immediately after the expiration of sixty days from the publication of this notice in the *Gazette* and in the *Kahiti*, to remove the said restrictions on the aliena-tion of the said lands.

f the said lands. Given under the hand of His Excellency Sir William Francis Drummond Jervois, Lieutenant-General in Her Majesty's Army, Knight Grand Cross of the Most Distinguished Order of Saint Michael and Saint George, Companion of the Most Honourable Order of the Bath, Governor and Commander-in-Chief in and over Her Majesty's Colony of New Zealand and its Dependencies, and Vice-Admiral of the same; and issued under the Seal of the said Colony, at the Government House, at Wel-lington, this third day of June, in the year of our Lord one thousand eight hundred and eighty-four. four.

JOHN BRYCE, Minister for Native Affairs.

GOD SAVE THE QUEEN!

SCHEDULE.

SCHEDULE. ALL that parcel of land containing 3 roods 9 perches, more or less, situated in the County of Hutt, and being portion of the block called Te Korokoro South. Bounded on the East by Native land, 252 links; on the South by Native land, 406 links; on the North-west by other part of the said block, 224 5 links; and towards the North-east by portion of the block called Te Korokoro North, 321 5 links. All that parcel of land containing 1 acre 1 rood 16 perches, more or less, situated in the County of Hutt, and being portion of the block called Te Korokoro North. Bounded towards the East by Native land, 806 links; towards the South-west by portion of the block called Te Korokoro South, 321 5 links; towards the North-west and West by other portions of the same block, Te Korokoro North, 694 1 links and 40 links; and towards the North by a stream, 60 links. Certain portions of land, forming together all that piece of land situated in the Hutt District, containing 10 acres 3 roods 5 perches, more or less. Commencing at the Korokoro Trigonometrical Station, and bounded thence generally North-westerly, North-easterly and Westerly by lines, 431 4 links, 406 links; 1058 links, 700 links, 204 2 links, 131 links, and 208 links; thence North-easterly by a line, 255 links; thencegenerally Easterly, South-easterly, Northerly, Southerly, and Easterly by lines, 350 links, 260 links, 111 links; thence Southerly by the Hutt Road, 517 5 links and 312 4 links; thence South-westerly to the commencing-point, 194 7 links. links.

Notice under "The Native Land Laws Amendment Act, 1883."

WM. F. DRUMMOND JERVOIS, (L.S.)

Governor. A PROCLAMATION.

WHEREAS the land described in the Schedule hereto is vested in certain aboriginal activity of the schedule hereto W is vested in certain aboriginal natives of New Zea-land, subject to certain restrictions on the alienation of such land, and application has been made for the removal of such restrictions;

It is hereby notified that it is the intention of His Excellency the Governor, immediately after the expiration of sixty days from the publication of this notice in the *Gazette* and in the *Kahiti*, to remove the said restrictions on the alienation of the said land.

Given under the hand of His Excellency Sir William Francis Drummond Jervois, Lieutenant-General in Her Majesty's Army, Knight Grand Cross of the Most Distinguished Order of Saint Michael and Saint George, Companion of the Most Honour-able Order of the Bath, Governor and Commander-in-Chief in and over Her Majesty's Colony of New Zoabard and its Dependencies and Vice Admiral Zealand and its Dependencies, and Vice-Admiral of the same; and issued under the Seal of the said Colony, at the Government House, at Auck-land, this twenty-second day of May, in the year of our Lord one thousand eight hundred and eighty-four eighty-four.

JOHN BRYCE, • Minister for Native Affairs.

GOD SAVE THE QUEEN!

SCHEDULE.

ALL that piece or parcel of land containing by admeasure-ment 187 acres 3 roods 32 perches, more or less, being the block of land called or known as the Whawhatiwahine Block, situated in the District of Wairarapa.

Notice under "The Native Land Laws Amendment Act, 1883."

WM. F. DRUMMOND JERVOIS, Governor. (L.S.)

A PROCLAMATION.

WHEREAS the land described in the Schedule hereto is vested in certain aboriginal natives of New Zealand, subject to certain restrictions on the alienation of such land, and application has been made for the removal of such restrictions: It is hereby notified that it is the intention of His Excellency

the Governor, immediately after the expiration of sixty days from the publication of this notice in the *Gazette* and in the Kahiti, to remove the said restrictions on the alienation of the said land.

Given under the hand of His Excellency Sir William en under the hand of His Excellency Sir William Francis Drummond Jervois, Lieutenant-General in Her Majesty's Army, Knight Grand Cross of the Most Distinguished Order of Saint Michael and Saint George, Companion of the Most Honourable Order of the Bath, Governor and Commander-in-Chief in and over Her Majesty's Colony of New Zealand and its Dependencies, and Vice-Admiral of the same; and issued under the Seal of the said Colony, at the Government House, at Auck-land, this twenty-second day of May, in the year of our Lord one thousand eight hundred and eighty-four. four.

JOHN BRYCE, Minister for Native Affairs.

GOD SAVE THE QUEEN !

SCHEDULE.

ALL that piece or parcel of land situated in the Provincial District of Wellington, containing by admeasurement 400 acres, more or less, and being Section No. 386 on the plan of Block IX., in the Wairoa Survey District.

Notice under "The Native Land Laws Amendment Act, 1883."

WM. F. DRUMMOND JERVOIS, Governor.

(L.S.)

A PROCLAMATION.

WHEREAS the lands described in the Schedule hereto are vested in certain aboriginal natives of New Zea-land, subject to certain restrictions on the alienation of such land, and application has been made for the removal of such restrictions

It is hereby notified that it is the intention of His Excel-lency the Governor, immediately after the expiration of sixty days from the publication of this notice in the *Gazette* and in the *Kahiti*, to remove the said restrictions on the alienation of the said land.

Given under the hand of His Excellency Sir William Francis Drummond Jervois, Lieutenant-General

in Her Majesty's Army, Knight Grand Cross of the Most Distinguished Order of Saint Michael and Saint George, Companion of the Most Honour-able Order of the Bath, Governor and Commander-in-Chief in and over Her Majesty's Colony of New Zealand and its Dependencies, and Vice-Admiral of the same; and issued under the Seal of the said Colony, at the Government House, at Auck-land, this twenty-ninth day of April, in the year of our Lord one thousand eight hundred and eighty-four. four.

JOHN BRYCE, Minister for Native Affairs.

GOD SAVE THE QUEEN!

SCHEDULE.

SCHEDULE. ALL that piece of land situated in the Provincial District of Auckland, containing 4 acres, more or less, situated in the Parish of Waiotahi, in the Whakatane Survey District, and being Allotment No. 280, and also being the whole of the land comprised in the Crown grant recorded in Volume xviii., folio 187, of the Register-book at Auckland. All that piece of land situated in the Provincial District of Auckland, containing 5 acres and 3 roods, more or less, situated in the Parish of Waiotahi, in the Whakatane Survey District, being Allotment No. 285, and being the whole of the land comprised in the Crown grant recorded in Volume xviii., folio 195, of the Register-book at Auckland.

Notice under "The Native Land Laws Amendment Act, 1883."

WM. F. DRUMMOND JERVOIS, (L.S.)

Governor. A PROCLAMATION.

WHEREAS the land described in the Schedule hereto W is vested in a certain half-caste native of New Zea-land, subject to certain restrictions on the alienation of such land, and application has been made for the removal of such restrictions

It is hereby notified that it is the intention of His Excel-lency the Governor, immediately after the expiration of sixty days from the publication of this notice in the *Gazette* and in the *Kahiti*, to remove the said restrictions on the aliena-tion of the said land.

Given under the hand of His Excellency Sir William Francis Drummond Jervois, Lieutenant-General in Her Majesty's Army, Knight Grand Cross of the Most Distinguished Order of Saint Michael and Saint George, Companion of the Most Honour-able Order of the Bath, Governor and Commanderable Order of the Bah, Governor and Commander-in-Chief in and over Her Majesty's Colony of New Zealand and its Dependencies, and Vice-Admiral of the same; and issued under the Seal of the said Colony, at the Government House, at Auck-land, this fourteenth day of April, in the year of our Lord one thousand eight hundred and eight four eighty-four.

JOHN BRYCE, Minister for Native Affairs.

GOD SAVE THE QUEEN!

SCHEDULE.

ALL that piece of land situated in the Hutt District, con-taining 10 acres 1 rood, more or less, being Subdivision No. 14 of Section No. 58 on the plan of the Hutt District, and being the whole of the land comprised in certificate of title, Vol. xxxi., folio 220.

Notice under "The Native Land Laws Amendment Act, 1883."

WM. F. DRUMMOND JERVOIS, (L.S.)

Governor. A PROCLAMATION.

WHEREAS the land described in the Schedule hereto is vested in certain aboriginal natives of New Zea-land, subject to certain restrictions on the alienation of such land, and application has been made for the removal of such restrictions:

such restrictions: It is hereby notified that it is the intention of His Excel-lency the Governor, immediately after the expiration of sixty days from the publication of this notice in the *Gazette* and in the *Kahiti*, to remove the said restrictions on the aliena-tion of the said land.

Given under the hand of His Excellency Sir William Francis Drummond Jervois, Lieutenant-General in Her Majesty's Army, Knight Grand Cross of the

1

Most Distinguished Order of Saint Michael and Saint George, Companion of the Most Honourable Order of the Bath, Governor and Commander-in-Chief in and over Her Majesty's Colony of New Zealand and its Dependencies, and Vice-Admiral of the same; and issued under the Seal of the said Colony, at the Government House, at Auck-land, this first day of April, in the year of our Lord one thousand eight hundred and eighty-four.

JOHN BRYCE, Minister for Native Affairs.

GOD SAVE THE QUEEN!

SCHEDULE.

ALL that piece of land situated in the Provincial District of Wellington, containing 2 acres 3 roods 5 perches, more or less, situate in the District of Wellington, being called or known by the name of Orangikaupapa No. 7, and numbered 3338 and being the land comprised in Crown-grant, Register-book, Vol. xxi., folio 231.

Notice under "The Native Land Laws Amendment Act 1883."

WM. F. DRUMMOND JERVOIS, (L.S.) Governor.

A PROCLAMATION.

WHEREAS the land described in the Schedule hereto VV is vested in certain aboriginal natives of New Zealand, subject to certain restrictions on the alienation of such land, and application has been made for the removal of such restrictions :

It is hereby notified that it is the intention of His Excellency the Governor, immediately after the expiration of sixty days from the publication of this notice in the *Gazette* and in the Kahiti, to remove the said restrictions on the aliena-tion of the said land.

Given under the hand of His Excellency Sir William en under the hand of His Excellency Sir William Francis Drummond Jervois, Lieutenant-General in Her Majesty's Army, Knight Grand Cross of the Most Distinguished Order of Saint Michael and Saint George, Companion of the Most Honour-able Order of the Bath, Governor and Commander-in-Chief in and over Her Majesty's Colony of New Zealand and its Dependencies, and Vice-Admiral of the same; and issued under the Seal of the said Colony, at the Government House, at Auck-land, this first day of April, in the year of our Lord one thousand eight hundred and eighty-four. JOHN BRYCE, Minister for Native Affairs. GOD SAVE THE QUEEN!

God save the Queen !

SCHEDULE.

ALL that piece or parcel of land situated in the Provincial District of Wellington, containing by admeasurement 1,023 acres 2 roods, more or less, and being a portion of Native Section No. 149 on the plan of the Township of Sandon, in the Manawatu District, and known by the name of the Kowakawa Posswa Kawakawa Reserve.

Notice under "The Native Land Laws Amendment Act, 1883.

WM. F. DRUMMOND JERVOIS, (L.S.) Governor.

A PROCLAMATION.

WHEREAS the land described in the Schedule hereto is vested in certain aborginal natives of New Zea-land, subject to certain restrictions on the alienation of such land, and application has been made for the removal of such restrictions

It is hereby notified that it is the intention of His Excel-lency the Governor, immediately after the expiration of sixty days from the publication of this notice in the *Gazette* and in the *Kahiti*, to remove the said restrictions on the alienation of the said land. Given under the hand of His Excellency Sir William

en under the hand of His Excellency Sir William Francis Drummond Jervois, Lieutenant-General in Her Majesty's Army, Knight Grand Cross of the Most Distinguished Order of Saint Michael and Saint George, Companion of the Most Honourable Order of the Bath, Governor and Commander-in-Chief in and over Her Majesty's Colony of New Zealand and its Dependencies, and Vice-Admiral of the Same i erund involve Steel of the scil of the same; and issued under the Seal of the said Colony, at the Government House, at Wellington, his eleventh day of March, in the year of our Lord one thousand eight hundred and eightyfour.

JOHN BRYCE,

Minister for Native Affairs.

GOD SAVE THE QUEEN!

SCHEDULE.

ALL that piece of land situated in the Te Aroha Survey Dis-ALL that piece of land situated in the Te Aroha Survey Dis-trict, containing 2 roods, more or less, being part of Section No. 17 of Block IX. on the map of Te Aroha Survey District, and part of the land described in Vol. xxiv., folio 166, of the Register-book, which said piece of land intended to be con-veyed is part of Block IX. on the map of the Te Aroha Gold Field Town; and is bounded towards the North-east by Lower Street, 150 links; towards the South-east by Bridge Street, 383.2 links; towards the North-west by Church Street, 150 links; and towards the North-west by other part of said Block IX. on said man 233.2 links IX. on said map, 333.2 links.

Notice under "The Native Land Laws Amendment Act, 1883."

WM. F. DRUMMOND JERVOIS, (L.S.) Governor.

A PROCLAMATION.

WHEREAS the land described in the Schedule hereto is vested in certain aboriginal natives of New Zea-land, subject to certain restrictions on the alienation of such land, and application has been made for the removal of such restrictions

It is hereby notified that it is the intention of His Excel-lency the Governor, immediately after the expiration of sixty days from the publication of this notice in the *Gazette* and in the *Kahiti*, to remove the said restrictions on the aliena-

tion of the said land. Given under the hand of His Excellency Sir William Francis Drummond Jervois, Lieutenant-General Francis Drummond Jervois, Lieutenant-General in Her Majesty's Army, Knight Grand Cross of the Most Distinguished Order of Saint Michael and Saint George, Companion of the Most Honour-able Order of the Bath, Governor and Commander-in Chief in and over Her Majesty's Colony of New Zealand and its Dependencies, and Vice-Admiral of the same; and issued under the Seal of the said Colony, at the Government House, at Auck-land, this twelfth day of May, in the year of our Lord one thousand eight hundred and eighty-four. four.

JOHN BRYCE, Minister for Native Affairs.

GOD SAVE THE QUEEN !

SCHEDULE.

ALL that piece or parcel of land situated in the Provincial District of Wellington, containing by admeasurement 400 acres, more or less, and being Section No. 387 on the plan of Block IX., in the Wairoa Survey District.

Native Land taken for Portion of Puatahi-West Coast Road.

WM. F. DRUMMOND JERVOIS,

Governor. ORDER IN COUNCIL.

At the Government Buildings, at Wellington, this twenty-fifth day of April, 1884.

Present: THE HONOURABLE THE MINISTER FOR NATIVE AFFAIRS PRESIDING IN COUNCIL.

IN pursuance and in exercise of the powers vested in him by "The Public Works Act, 1882," and of all other. powers in anywise enabling him in this behalf, His Excellency Sir William Francis Drunnmond Jervois, the Governor of the Colony of New Zealand, by and with the advice and consent of the Executive Council of the said colony, doth hereby order that the Government work known as the portion of the Puatahi-West Coast Road shall and may be constructed on or through the narcel of land more particularly described r tratam-west coast road shaft and may be constructed on or through the parcel of land more particularly described in the Schedule hereto, and delineated in the plan marked P.W.D. 11302, deposited in the office of the Minister for Public Works, at Wellington, in the Provincial District of Wellington, in the said colony.

SCHEDULE.

ALL that road-line, of an average width of 100 links, inter-secting the Puatahi Native Reserve, Hoteo Block, Tauhoa Survey District, Provincial District of Auckland, and containing approximately 13 acres 2 roods, more or less, com-mencing at a point on the south-eastern boundary of the

Puatahi Native Reserve aforesaid distant 5150 links from the Hoteo River, and running thence in a north-westerly direction, 2500 links; thence running in a north-easterly direction through the Puatahi Native Settlement, 11000 links, to the Hoteo Bridge: be all the above areas and link-ages either more or less; as the same is more particularly delineated upon the plan marked P.W.D. 11302, deposited in the office of the Minister for Public Works, at Wellington, in the Provincial District of Wellington... FORSTER GORING, Clerk of the Executive Council. Puatahi Native Reserve aforesaid distant 5150 links from |

Clerk of the Executive Council.

"The Education Act, 1877."-District High School Fees.

WM. F. DRUMMOND JERVOIS, Governor.

ORDER IN COUNCIL.

At the Government Buildings, at Wellington, this thirteenth day of May, 1884.

Present:

THE HONOURABLE THE PREMIER PRESIDING IN COUNCIL. THE HONOURABLE THE PREMIER PRESIDING IN COUNCIL. In exercise and pursuance of the powers and authorities vested in him by "The Education Act, 1877," the Governor, with the advice and consent of the Executive Council of the colony, doth make the regulation hereto annexed prescribing the fees to be paid at the Masterton District High School, and, with the like advice and consent, doth prescribe that this order shall take effect from the date hereof. hereof.

REGULATION.

In the District High School at Masterton the fees for higher education within the meaning of section 56 of "The Educa-tion Act, 1877," shall be—For one subject twenty shillings a quarter, and for each additional subject ten shillings a quarter.

FORSTER GORING, Clerk of the Executive Council

Extending Time for Preparation of Burgess Roll of Borough of Hawera.

WM. F. DRUMMOND JERVOIS, Governor.

ORDER IN COUNCIL.

At the Government House, at Wellington, this thirtieth day of May, 1884.

Present:

HIS EXCELLENCY THE GOVERNOR IN COUNCIL.

WHEREAS it has been made to appear that certain things required to be done by "The Municipal Corporations Act, 1876," in connection with the making and revision of the burgess lists or rolls of the Borough of Hawera, cannot be done by or within the time required by the said Act:

Act: Now, therefore, His Excellency the Governor of the Colony of New Zealand, in exercise and pursuance of the powers and anthorities vested in him by the twelfth section of the said Act, and by and with the advice and consent of the Executive Council of the said colony, doth hereby extend the time for the doing of the said things in connection with the burgess lists or rolls of the said Borough of Hawera, and doth declare that the time for the doing of such several things shall be those which are specified in the Schedule hereto. hereto.

SCHEDULE.

For making out the burgess list: On or before the 30th May, 1884. 2. Public notification of the burgess list, and the defaulters?

list being ready for inspection : On or before the 3rd June, 1884.

1884.
3. Burgess and defaulters' list open for inspection, and delivery of objections thereto: Until the 16th June, 1884.
4. Inspection of list of objections: From the 16th June to the 20th June, 1884.
5. Sitting of Council to determine claims and objections: Between the 20th June and the 25th June, 1884.
6. Burgess roll to come into force: On the 28th June, 1884.
FORSTER GORING, Clark of the Evenutive Council

Clerk of the Executive Council.

The Industrial Association of Canterbury incorporated under "The Industrial Societies Act, 1883."

WM. F. DRUMMOND JERVOIS, Governor.

ORDER IN COUNCIL.

At the Government House, at Wellington, this fourth day of June, 1884.

Present:

HIS EXCELLENCY THE GOVERNOR IN COUNCIL.

N exercise of the powers and authorities vested in him by "The Industrial Societies Act, 1883," His Excellency

the Governor of the Colony of New Zealand, by and with the advice and consent of the Executive Council of the said colony, doth hereby incorporate the members of the Indus-trial Association of Canterbury into a corporate body under the said Act, under the style and title of "The Industrial Association of Canterbury."

FORSTER GORING, Clerk of the Executive Council.

Delegation of Powers under "The Mines Act, 1877."

WM. F. DRUMMOND JERVOIS, Governor.

WHEBEAS by the one hundredth section of "The Mines Act, 1877," the Governor is empowered to delegate to the Chairman of the County Council of any county in any mining district all the powers vested in the Governor by subsections four and five of section fifty-one of thet Act. that Act:

that Act: Now, therefore, I, Sir William Francis Drummond Jervois, the Governor of the Colony of New Zealand, do hereby, in exercise of the powers vested in me by the said Act, delegate unto the Chairman for the time being of the County Council of Waitaki all the powers vested in the Governor by section fifty-one of "The Mines Act, 1877," of making, altering, and amending and revoking rules and regulations for the purposes contained in subsections four and five of the said section fifty-one; and I do hereby declare that the powers hereby delegated shall be exercised and performed only over the mining reserves in Blocks IX. and X., Maerewhenua Survey District, within the said County of Waitaki, and by and with the consent of the County Council of the said County of Waitaki. Waitaki.

Given under the hand of His Excellency Sir William Francis Drummond Jervois, Lieutenant-General in Her Majesty's Army, Knight Grand Cross of the Most Distinguished Order of Saint Michael and Saint George, Companion of the Most Honourable Order of the Bath, Governor and Commander-in-Chief in and over Her Majesty's Colony of New Zealand and its Dependencies, and Vice-Admiral of the same; and issued under the Seal of the said Colony, at the Government House, at Wellington, this thirtieth day of May, in the year of our Lord one thousand eight hundred and eighty-four. Ww. BOLLESTON

WM. ROLLESTON.

GOD SAVE THE QUEEN!

Appointing a Polling-place for East Coast Electoral District.

WM. F. DRUMMOND JERVOIS, Governor.

WHEREAS by the sixth section of "The Regulation of Elections Act, 1881," it is enacted that the Governor may from time to time appoint, alter, and abolish polling-places for each electoral district within the limits thereof; and that after the issue of a writ for an election in any dis-trict, and until such election is over, no change shall be made in the polling-places appointed for such district, unless such election cannot be held without some such change being made made :

And whereas by warrant dated the ninth day of November, one thousand eight hundred and eighty-one, the Governor appointed the schoolhouse, Tokomaru, to be a polling-place for the Electoral District of East Coast, and the said schoolhouse has since been destroyed by fire : And whereas a writ was on the twenty-fourth day of May

And whereas a writ was on the twenty-ionthi day of May instant issued, addressed to the Returning Officer for the said Electoral District of East Coast, commanding him to proceed to the election of a member to serve in the House of Repre-sentatives for the said district; but such election cannot be held without the appointment of a polling-place at Toko-maru, in the place of the schoolhouse so destroyed by fire as a force id. aforesaid

Now, therefore, I, William Francis Drummond Jervois, the Governor of the Colony of New Zealand, do hereby appoint

The Residence of Mr. Robert Warner, at Tokomaru,

to be a polling-place for the Electoral District of East Coast, in lieu of the schoolhouse so destroyed by fire as aforesaid.

As witness the hand of His Excellency the Governor, this third day of June, one thousand eight hun-dred and eighty-four.

ł

THE NEW ZEALAND GAZETTE.

Places and Times appointed for Vaccination, Awitu, Raglan, Dargaville, and Carterton Districts.

WM. F. DRUMMOND JERVOIS, Governor.


WM. F. DRUMMOND JERVOIS, Governor. In pursuance and exercise of the powers vested in me by "The Public Health Act, 1876," I, William Francis Drummond Jervois, the Governor of New Zealand, do hereby appoint the several places mentioned in the second column of the Schedule hereto as and to be the places at which the Public Vaccinators appointed for the respective districts mentioned in the first column of the said Schedule shall attend for the performance of vaccination, as required by the said Act; and I do hereby give notice that each such Public Vaccinator will attend at the respective places aforesaid, for the purpose of performing such vaccination, on the days and at the hours set forth in the third column of the said Schedule opposite the name of each such place; and, further, that at each such place as last aforesaid the Public Vaccinator will attend, for the purpose of inspecting the progress of such vaccination in the persons so vaccinated, on the days and at the hours respec-tively set forth in the fourth column of the said Schedule opposite the name of each such place.

SCHEDULE.

District for which Public Vaccinator appointed.			Place where Vaccination to be performed.	Days and Hours fixed for Performance of Vaccination.	Days and Hours fixed for inspecting the Progress of Vaccination.
Awitu	•••		No.1 Schoolhouse, Awitu	The first Saturday in March and October, at 11 a.m.	The second Saturday in March and October, at 11 a.m.
. "	••	••	The Schoolhouse, Pollock Settlement	The first Friday in March and Octo- ber, at 2 p.m.	The second Friday in March and October, at 2 p.m.
"	••	••		The second Saturday in February and August, from 12 noon until 1 p.m.	The third Saturday in February and August, from 12 noon until 1 p.m.
\mathbf{Raglan}	••			The first Monday in March and October, from noon until 1 p.m.	The second Monday in March and October, from noon until 1 p.m.
Dargavil	le	••	Mr. Norton's Surgery,	Every Monday, from 11 a.m. until	Every Monday, from 11 a.m. until
Carterton	n		Dargaville. The Dispensary of Mr. W. J. Lindop, Carterton	l p.m. Every Monday, from 11 a.m. until 1 p.m.	1 p.m. Every Monday, from 11 a.m. until 1 p.m.

As witness the hand of His Excellency the Governor, this thirtieth day of May, one thousand eight hundred and eighty-four.

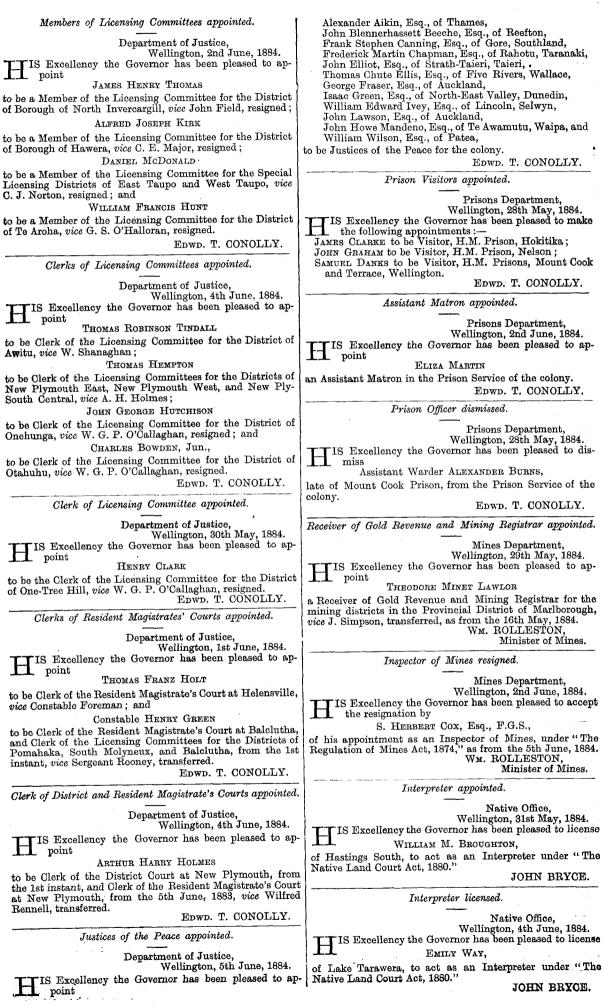
THOMAS DICK.



EDWD. T. CONOLLY.

[No. 67

1



915

Land Claims Commissioner, &c., appointed.

General Crown Lands Office, Wellington, 4th June, 1884. IS Excellency the Governor has been pleased to ap-point

point GEORGE BOUTFLOWER DAVY, Esq.,

to be a Commissioner for hearing and deciding claims to land by persons claiming title thereto from, through, or under the New Zealand Company; and also to be a Commissioner under "The Lost Land Orders Act, 1861," to act within the Pervineial District of Wallington

Minister of Lands.

Crown Lands Ranger appointed.

General Crown Lands Office,

Wellington, 4th June, 1884. IS Excellency the Governor has been pleased to ap-point Mr. JOSEPH RAWLINGS FUSSELL

to be a Crown Lands Ranger for the Land District of Canterbury.

WM. ROLLESTON. Minister of Lands.

Volunteer Officers appointed.

Defence Office,

Wellington, 4th June, 1884. weilington, 4th June, 1884. III IS Excellency the Governor has been pleased to make the under-mentioned empeintmenter the under-mentioned appointments :-Southland Hussar Volunteers.

Thomas Bain Whitton to be Honorary Surgeon. Date of commission, 19th May, 1884. Dunedin Cavalry Volunteers.

Millen Coughtrey to be Honorary Surgeon. Date of commission, 7th March, 1884.

Thames Naval Artillery.

Henry Martin Payne to be Honorary Surgeon. Date of commission, 24th April, 1884.

Wairoa Rifle Volunteers.

Edward George Leger Erson to be Honorary Surgeon. Date of commission, 8th February, 1884. JOHN BRYCE.

Members of Medical Board appointed.

Defence Office, Wellington, 30th May, 1884.

H IS Excellency the Governor has been pleased to appointJAMES FORRESTER MATTHEWS, M.R.C.S., and

EDWARD MENZIES, M.R.C.S., to be Members of the Medical Board, constituted the 12th November, 1866, under "The Military Pensions Act, 1866." JOHN BRYCE.

Volunteer Officers resigned.

Defence Office,

Wellington, 5th June, 1884. IS Excellency the Governor has been pleased to accept the resignation of the commissions held by the undermentioned officers :-

Southland Hussar Volunteers. mes Gardiner. Date of resignation, 29th Lieutenant James Gardiner. April, 1884.

E Battery of Artillery. Lieutenant Rowland Parker Hill. Date of resignation, 30th

١

April, 1884.

Nelson City Rifle Volunteers. Captain Charles Edward Bunny. Date of resignation, 22nd Åpril, 1884.

Greytown Rifle Volunteers. Captain John Tully. Date of resignation, 24th May, 1884. JOHN BRYCE.

Resignation of Justice of the Peace accepted.

Department of Justice, Wellington, 4th June, 1884. IS Excellency the Governor has been pleased to accept the resignation by JOHNSTON DOUGAL, Esq.,

of Maungatawhiri Valley, of his appointment as a Justice of the Peace for the Colony.

EDWD. T. CONOLLY.

Abolishing and appointing Polling-places for the Ashburton Electoral District.

Colonial Secretary's Office, Wellington, 30th May, 1884. IIS Excellency the Governor has been pleased to abolish the Post Office, Methven, and the Road Board Office, Westerfield, as polling-places under "The Regulation of Elections Act, 1881," for the Electoral District of Ashburton: ond to concept of Ashburton; and to appoint

The Road Board Office, Methven,

The Schoolhouse, Greenstreet, and The Schoolhouse, Hinds,

to be polling-places, under the said Δct , for the said Electoral District of Ashburton.

THOMAS DICK.

Notice to Owners of Native Land under "The Crown and Native Lands Rating Act, 1882."

"TE Ture Reiti i nga Whenua o te Karauna me nga. Whenua Maori, 1882," me te Ture Whakatikatika i taua Ture.

taua Ture. Kr te tanganta nana, ki nga tangata ranei na ratou nga whenua kua whakahuatia i roto i nga rooru whakatu i nga utu o nga whenua Maori, kua tukua atu nei ki nga poari takiwa e mau nei nga ingoa i roto i te Kupu Apiti ki tenei, i raro i nga tikanga o nga Ture kua whakahuatia i runga aka nei me era atu Ture katoa e pa ana e whai tikanga ana. Notemea kua tukua mai he tono ki ahau Te Minita Whakahaere i nga Moni o Niu Tireni, e mau nei toku ingoa i raro iho nei, e nga poari takiwa e tetahi tangata ranei mo te taha ki a ratou, i raro i nga tikanga o "Te Ture Reiti i nga Whenua o te Karauna me nga Whenua Maori, 1882," kia utua nga reiti e meingatia ana kia utua i runga i nga tikanga utua nga reiti e meingatia ana kia utua i runga i nga tikanga o aua rooru :

He panuitanga tenei ki a koutou ki ia tangata ki ia tangata He panuitanga tenei ki a koutou ki ia tangata ki ia tangata o koutou, kia mohio ai koutou kua takoto nga rooru o nga whenua Maori ki nga tari o aua poari takiwa ko aua rooru ho mea tuhi ki te reo Maori, a e whatsatu ana hoki i nga utu o nga whenua Maori kua whakahuatia i runga i sua rooru me nga reiti e tika ana kia utua i raro i nga tikangao taua Ture. Na he tono tenei ki a koutou ki ia tangata ki ia tangata hoki o koutou nga tangata na ratou aua whenua kia utua e koutou aua roiti a te 10 o ra o Hune, 1884, i mua mai ranei o taua ra, me utu e koutou aua moni reiti i te tari o te poari o te takiwa i takoto ai aua whenua, tena te whakatu-ranga kei te Kupu Apiti. ranga kei te Kupu Apiti.

KUPU APITI.

Te Ingoa o te Paori Takiwa.	Te Tari o te PaoriTakiwa e utua ai nga Moni Reiti.
Rori Poata o Aparima	e utua ai nga Moni Reiti. Riverton. Westport. New Plymouth. Collingwood. Greymouth. Christchurch. Moutere ki Raro. Ngaruawahia. Hastings, Haaki Pel. Omaha. Opunake. WhangareI. Havelock. Gisborne. Petone. Rahotu. Pollock. Biwaka. Brighton. Nelson. Mosgiel. Temuka. New Plymouth. Tataraimaka. Waikouaiti. Waimate.
Kaute Kaunihera o Waikouaiti	Waikouaiti.
Kaute Kaunihera o Waimate Kaute Kaunihera o Waitaki	Waimate. Oamaru.
Rori Poata o Waitaki	Oamaru.
Kaute Kaunihera o Wallace Rori Poata o Wellington	Riverton. Hutt.
Rori Poata o Whenuakura me Wai-	Waverley.
totara	•
Rori Poata o Wairoa	Waverley.
Rori Poata o Whaingaroa	Waitetuna.

Ka tuhia nei toku ingoa i tenei te 29 o nga ra o Mei. 1884.

H. A. ATKINSON.

TRANSLATION.

916

"THE Crown and Native Lands Bating Act, 1882," and the Amendment thereof.

To each and every the owner or owners of land described in the substituted valuation rolls of Native lands supplied to the local bodies, the names of which are set forth in the Schedule hereunder, under the provisions of the above Acts and all other Acts affecting the same or relating thereto.

and all other nots allecting the same or relating thereto.
Whereas demand having been made to me, the undersigned Colonial Treasurer of the Colony of New Zealand, in accordance with the provisions of "The Crown and Native Lands Rating Act, 1882," by or on behalf of the said local bodies, for payment of the rates appearing to be payable under or by virtue of the said rolls:
Notice is break given to you and coch and coch and the said rolls.

by virtue or the said rolls: Notice is hereby given to you and each and every of you that rolls of Native lands are now deposited at the offices of the said several local bodies, which said rolls are in the Maori language, and show the rateable value of the Native

Maori language, and show the rateable value of the Native lands therein mentioned or described, and the amount of rates due in respect thereof under the said Act. And you and each and every of you, the owners of the said lands, are hereby required and directed to pay the said rates on or before the tenth day of June, 1884, such payment to be made by you at the office of the local body in whose district the lands affected are respectively comprised, and as noted in the said Schedule.

SCHEDULE.

Particular and a second se	1
Name of Local Body.	Office of Local Body where Payment is
	to be made.
Aparima Road Board	Riverton.
Buller County Council	Westport.
Barrett Road Board	New Plymouth.
Collingwood Road Board	Collingwood.
Grey County Council	Greymouth.
Heathcote Road Board	Christchurch.
Lower Moutere Road Board	Lower Moutere.
Ngaruawahia Town Board	Ngaruawahia.
Okawa Road Board	Hastings, H.B.
Omaha Road Boad	Omaha.
Opunake Town Board	Opunake.
Otaika Road Board	Whangarei.
Pelorus Road Board	Havelock.
Poverty Bay Road Board	Gisborne.
Petone Town Board	Petone.
Parihaka Road Board	Rahotu.
Pollock Settlement Road Board	Pollock.
Riwaka Road Board	Riwaka.
Seaside Road Board	Brighton.
Suburban North Road Board	Nelson.
Taieri County Council	Mosgiel.
Temuka Road Board	Temuka.
Taranaki County Council	New Plymouth.
Tataraimaka Road Board	Tataraimaka.
Waikouaiti County Council	Waikouaiti.
Waimate County Council	Waimate.
Waitaki County Council	Oamaru.
Waitaki Road Board	Oamaru.
Wallace County Council	Riverton,
Wellington Road Board	Hutt.
Whenuakura-Waitotara Road Board	
Wairoa Road Board	Waverley.
Whaingaroa Road Board	Waitetuna.

As witness my hand this twenty-ninth day of May, one thousand eight hundred and eighty-four. H. A. ATKINSON.

Letters of Naturalisation issued.

Colonial Secretary's Office,

Wellington, 31st May, 1884. IS Excellency the Governor has been pleased to issue Letters of Naturalisation, under "The Aliens Act, 1880," in favour of the under-mentioned persons :---

Name.	Occupation.	Residence.
Niels Andrew Anderson Gustaf Larsen Louis August Mathieson Frederic Francis Kep-	Labourer	Pahautanui. Ormondville. Norsewood. Fortrose.
pler Ole Olsen Lund Charles Henry Pankow Jes Jessen Duus John Ehlers	Farmer Master mariner Labourer Publican	Norsewood. Auckland. Norsewood. Ross.

THOMAS DICK.

[No. 67

١

í

Special Rules under "The Regulation of Mines Act, 1874."

Mines Department, Wellington, 4th June, 1884. THE under-mentioned special rules for the Bannockburn Coal Mine, Otago District are published in accord Coal Mine, Otago District, are published in accordance with the provisions of section 31 of "The Regulation of Mines Act, 1874."

WM. ROLLESTON Minister of Mines.

The penalties for the violation of any special rules esta-blished under "The Regulation of Mines Act, 1874," and for offences against the Act, are provided for in sections 23 to 28, in Part VI.

SPECIAL RULES.

1. No officer in a place of trust shall depute another person to do his work without the sanction of his superior;

person to do his work without the sanction of his superior; and no person in a place of trust shall absent himself without having previously obtained the permission of his superior officer for his term of absence. 2. Intoxicating drinks shall not be allowed in or about the mine without the consent of the manager, and then only in cases of necessity; and no person in a state of intoxication shall be allowed to be in or about the mine.

Manager.

 The manager shall take all reasonable means for carrying out the requirements of the Act and special rules, by publishing and, to the best of his power, enforcing them. He shall be responsible for the appointment of a sufficient number of competent persons to carry out the requirements of the Act and the special rules, and also to see that the working of the mine is carried on with all reasonable provisions for the safety of the persons employed.
 The manager shall see that an adequate amount of ventilation is constantly produced in the mine, to dilute and render harmless noxious gases to such an extent that the working-places of the shafts, levels, stables, and workings of the mine, and the travelling roads to and from such working-places, shall, so far as is reasonably practicable, be in a fit state for working and passing therein.
 The manager shall see that an ample supply of timber, props, sprags, and other requisite materials are always on the premises, and that the sides in all working-places are properly secured by the persons working in them, and that the roof and sides of every travelling road be made and kept secure. 3. The manager shall take all reasonable means for carry-

secure

6. Where a place is likely to contain a dangerous accumu-lation of water, the manager shall see that the working ap-proaching such place does not exceed eight feet in width, and that there is constantly kept at a sufficient distance, not being less than five yards in advance, at least one bore-hole near the centre of the working, and sufficient flank bore-boles on each side. holes on each side.

hear the centre of the working, and sufficient hank bore-holes on each side. 7. The manager shall see that the air-ways and air-crossings are kept properly opened, and shall travel through the air-ways at least once a week. He shall see that a ventilating furnance or other ventilating apparatus is pro-vided, if the natural current be insufficient, and that the same is properly attended to. 8. The manager shall see that all the provisions contained in this Act as to the employment of boys and male young persons are strictly enforced. 9. The manager shall see that all places not in actual use are properly fenced across the whole width, so as to prevent persons inadvertently entering the same. 10. The manager shall see that all the provisions con-tained in the Act relating to the use of gunpowder and other explosive substances used in the mine are strictly enforced. 11. The manager shall see that proper man-holes and signals which are made or provided are kept in good order according to the provisions of the Act. 12. The manager shall withdraw men from working-places which are in any way unsafe.

which are in any way unsafe.

Miners.

13. Every miner shall, under the direction of the manager, set a sufficient quantity of props and bars for safely sup-porting the roof and sides in his working-place. The timber shall be properly set, and be removed and renewed as often

as is necessary.
14. No miner shall use or allow to be used any gunpowder, except in conformity with General Rule 2.
15. In addition to the examination by the underviewer or

b. In addition to the examination by the underview of other officer, each work-person must examine his working-place before commencing work and from time to time during. his shift, and withdraw in case of danger.
16. Any person discovering any stoppage or derangement of the ventilation, injury to air-crossings, doors, stoppings, brattices, or air-pipes, or observing any obstruction in an air-course, a weakness in the roof, or deficiency of timber,

the manager or underviewer. 17. Any person passing through a door must instantly close it; and no person shall injure a door or leave it open, break down or interfere with a stopping or a brattice, obstruct or damage an air-course, air-crossing, or air-pipe, or remove a caution-board or danger-signal, or do anything to interfere with the proper working of the mine, without an order from the manager. No door must be propped or fastened back whilst on its hinges. All doors must be kept in good repair, and hung so that they will fall to of themselves. 18. No person shall leave any light or any gunpowder in any part of the mine when leaving his work. 19. Shots must be rammed with soft material not likely to strike fire, and no person shall fire shots without authority

strike fire, and no person shall fire shots without authority from the manager.

20. When a shot has missed fire it shall not be unrammed. but shall be reported to the manager, and the place shall not be approached without the permission of the manager.

not be approached without the permission of the manager. 21. No person shall ride upon any tub or tram without the permission of the manager. No person shall go before any tram or tub on any incline, brow, or slope unless duly authorized. Every person working on any incline, brow, or slope shall secure his tub from getting loose; and before he attempts to take a tub down shall ascertain that he has proper scotches or other means for stopping it on the way when required. He shall not take more than one tub down at a time unless he has the means of holding them, and when on the way he shall keep behind. Where machinery is used he shall not, without hooking or otherwise securing it, place a tub on the plates or rails so that it could run down. The taker-off at the bottom of a steep incline or jig shall not be in front of the tub when it is in motion.

Brakesman on Incline and Engine-planes.

22. The brakesman shall during work see that the machinery, ropes, signals, &c., are in proper working order, and, if he perceive anything wrong, at once report the same to the underviewer or his deputy. He must be cautious in conducting the wagons, and see that they are securely coupled. He shall pay attention to giving and receiving the necessary signals.

23. The underviewer or his deputy shall see that proper stops and blocks are fixed at the top of each incline.

Enginewright.

24. The enginewright or some competent person shall daily inspect the engines, boilers, steam-gauges, water-gauges, feed-pumps, safety-valves, indicators, brakes, drums, ropes, chains, cages, and all other machinery used for the purpose of raising men or materials from the mine, and shall cause

the same to be in a state of efficient repair. 25. The enginewright shall see that the bells and signals required by this Act are fixed and maintained in working order, and that the engineman understands the code of signals. 26. Where reprint the transformed and the second signals.

26. The enginewright shall report any breakage or derange ment of machinery to the manager or engineer.

27. The enginewright or some competent person shall see that each boiler is laid off and cleaned when required; he shall make a careful examination of the same and all its connections, and not allow it to work unless in good working

order. 28. The enginewright or some competent person shall see that all the signals are fixed that are required by the Act. 29. The enginewright shall see that every fly-wheel, and all exposed and dangerous parts of the machinery, shall be convolut found securely fenced.

Enginemen and Stokers.

80. Each engineman shall, every morning before com-mencing work, examine his engine and all the machinery connected therewith, and immediately report any defect to

the manager or enginewright. 31. The engineman must run the ropes and loaded cages slowly up and down the pit before any person ascends or descends.

32. No one shall interfere with the engine except the engineman.

engineman. 33. The engineman or stoker shall from time to time during the day examine the fittings of the boilers, and at once report any defects to the manager or enginewright. The stoker shall from time to time examine the floats, safety-valves, and steam-gauges, so as to ascertain the level of the water and pressure of the steam.

Additional Rules under "The Court of Appeal Act, 1882."

1

BY virtue and in pursuance of the powers in us vested by section 25 of "The Court of Appeal Act, 1882," we, being three Judges of the Court of Appeal, do hereby make

the following additional rule touching the practice and procedure of the Court:—

The appellant against any judgment of the Supreme Court shall, on or before the day appointed for the sitting of the Court of Appeal, set down with the Registrar of the Court of Appeal the cause in which he intends to move; and shall at the same time lodge with the Registrar at least three copies of the written recent for the judgment appeal descint if of the written reasons for the judgment appealed against, if such reasons have been given in writing, otherwise of some authentic report thereof, together with copies of such pleadings and evidence as the Judge whose decision is appealed against shall order.

Given under our hands at Wellington, this 31st day of May, 1884.

ALEXANDER J. JOHNS	TON.
C. W. RICHMOND.	
THOMAS B. GILLIES.	

Native Land Court .-- Application for Rehearing of Claim dismissed.

NATIVE LAND COURT, NEW ZEALAND, WELLINGTON DISTRICT.

IN the matter of a judgment of the Court given at Wai-pawa, in the Gisborne District, on the 22nd day of October, 1883, upon the hearing of a claim to succeed to the interest of Apiata te Mataitaua in a block of land situate in the Otaki District, and known as "Te Awapuni No. 363;" and in the matter of the application of Wiremu Apiata te Mataitaua fon a rehearing upon gueb claim Mataitaua for a rehearing upon such claim. I, John Edwin Macdonald, Chief Judge of the said Court,

and in exercise of the authority in that behalf vested in me, do hereby dismiss such application. Dated this 22nd day of May, 1884.

J. E. MACDONALD Chief Judge.

Notice under "Native Land Laws Amendment Act, 1883."

JOHN EDWIN MACDONALD, Chief Judge of the Native I, Land Court, do hereby, in compliance with the duty imposed upon me by "The Native Land Laws Amendment Act, 1883," give notice that on the 20th day of May, 1884, the Act, 1883," give notice that on the 20th day of May, 1884, the title to the land mentioned in the Schedule herein became, within the meaning of the said Act, ascertained; and, further, that dealings with the said land will cease to be prohibited by the provisions of the said Act on the 20th day of June by the provisions of the said Act on the 29th day of Juns, 1884.

SCHEDULE.

NAME by which land is known: Pokohu C. Native Land Court District wherein situate: Bay of Plenty. Area: 8,530 acres.

Dated this 20th day of May, 1884.

J. E. MACDONALD, Chief Judge.

Notice under " Native Land Laws Amendment Act. 1883."

JOHN EDWIN MACDONALD, Chief Judge of the Native L, Land Court, do hereby, in compliance with the duty-imposed upon me by "The Native Land Laws Amendment Act, 1883," give notice that on the 21st day of May, 1884, the title to the lands mentioned in the Schedule herein became, within the meaning of the said Act, ascertained; and, further, that dealings with the said lands will cease to be prohibited by the provisions of the said Act on the 30th day of Laws by the provisions of the said Act on the 30th day of June, 1884.

SCHEDULE.

NAME by which land is known: Pokohu A. Native Land Court District wherein situate: Bay of Plenty. Area: 6,870 acres.

Name by which land is known: Pokohu B. Native Land Court District wherein situate: Bay of Plenty. Area: 11,440 acres.

Dated this 21st day of May, 1884.

J. E. MACDONALD Chief Judge.

Notice under "Native Land Laws Amendment Act, 1883."

I, JOHN EDWIN MACDONALD, Chief Judge of the Native mposed upon me by "The Native Land Laws Amendment Act, 1883," give notice that on the 22nd day of May, 1884, the title to the lands mentioned in the Schedule herein became, within the meaning of the said Act, ascertained; and, further, that dealings with the said lands will cease to be prohibited by the provisions of the said Act on the 1st day of July, 1884.

SCHEDULE.

NAME by which land is known: Pokohu D. Native Land Court District wherein situate: Bay of Plenty. Area: 9,030 acres.

Name by which land is known: Pokohu E. Native Land Court District wherein situate: Bay of Plenty. Area: 1,000 BCTCS.

Dated this 22nd day of May, 1884.

J. E. MACDONALD, Chief Judge.

Notice under "Native Land Laws Amendment Act, 1883."

I, JOHN EDWIN MACDONALD, Chief Judge of the Native imposed upon me by "The Native Land Laws Amendment Act, 1883," give notice that on the 23rd day of May, 1884, the title to the lands mentioned in the Schedule herein became, within the meaning of the said Act, ascertained; and, further, that dealings with the said lands will cease to be prohibited by the provisions of the said Act on the 2nd day of July, 1884.

SCHEDULE.

NAME by which land is known: Matahina B. Native Land Court District wherein situate: Bay of Plenty. Area: 1,500 acres.

Name by which land is known : Matahina C. Native Land Court District wherein situate: Bay of Plenty. Area: 1,000 ecres.

Name by which land is known: Matahina C, No. 1. Native Land Court District wherein situate : Bay of Plenty. Area : 1,000 acres.

Dated this 23rd day of May, 1884.

J. E. MACDONALD,

Chief Judge.

Notice under "Native Land Laws Amendment Act. 1883."

JOHN EDWIN MACDONALD, Chief Judge of the Native 1 Land Court, do hereby, in compliance with the duty imposed upon me by "The Native Land Laws Amendment Act, 1883," give notice that on the 25th day of May, 1884, the title to the lands mentioned in the Schedule herein became, within the meaning of the said Act, ascertained; and, further, that dealings with the said lands will cease to be prohibited by the provisions of the said Act on the 4th day of July, 1884.

SCHEDULE.

NAME by which land is known: Matahina A, No. 1. Native Land Court District wherein situate: Bay of Plenty. Area: 53,796 acres.

Name by which land is known: Matahina A, No. 2. Native Land Court District wherein situate: Bay of Plenty. Area: 2,000 acres.

Name by which land is known : Matahina A, No. 3. Native Land Court District wherein situate : Bay of Plenty. Area :

10,000 acres. Name by which land is known : Matahina A, No. 4. Native Land Court District wherein situate : Bay of Plenty. Area :

1 acre. Name by which land is known : Matahina A, No. 5. Native

Land Court District wherein situate: Bay of Plenty. Area: 8 acres.

Name by which land is known: Matahina D. Native Land Court District wherein situate : Bay of Plenty. Area : 1,000 acres.

Dated this 25th day of May, 1884.

J. E. MACDONALD, Chief Judge.

Notice under "Native Land Laws Amendment Act, 1883."

JOHN EDWIN MACDONALD, Chief Judge of the Native Land Court, do hereby give notice that on the 5th day of March, 1884, the title to the land mentioned in the Schedule herein became, within the meaning of "The Native Land Laws Amendment Act, 1883," ascertained; and, further, that dealings with the said land ceased to be pro-hibited by the provisions of the said Act on the 14th day of April, 1884.

SCHEDULE.

NAME by which land is known: Rangitoto (D'Urville's Island). Native Land Court District wherein situate: Nelson. Area: 38,000 acres by estimation.

Dated this 26th day of May, 1884.

J. E. MACDONALD, Chief Judge. Notice under "Native Land Laws Amendment Act, 1883."

I, JOHN EDWIN MACDONALD, Chief Judge of the Native day of February, 1884, the title to the land mentioned in the Schedule herein became, within the meaning of "The Native Land Laws Amendment Act, 1883," ascertained; and, further, that dealings with the said land ceased to be pro-hibited by the provisions of the said Act on the 29th day of March, 1884.

SCHEDULE.

NAME by which land is known : Wharehanga. Native Land Court District wherein situate: Wairarapa. Area: 194 acres 1 rood.

Dated this 26th day of May, 1884.

J. E. MACDONALD. Chief Judge.

Notice under "Native Land Laws Amendment Act, 1883."

T, JOHN EDWIN MACDONALD, Chief Judge of the Native imposed upon me by "The Native Land Laws Amendment Act, 1883," give notice that on the 20th day of May, 1894, the title to the land mentioned in the Schedule herein became, within the meaning of the said Act, ascertained; and, further, that dealings with the said land will cease to be prohibited by the provisions of the said Act on the 29th day of June, 1884. 1884.

SCHEDULE.

NAME by which land is known : Mangaokura. Native Land Court District wherein situate : Poverty Bay. Area : 2,700 acres

Dated this 27th day of May, 1884. J. E. MACDONALD, Chief Judge.

Notice under " Native Land Laws Amendment Act, 1883."

JOHN EDWIN MACDONALD, Chief Judge of the Native JOHN EDWIN MACDONALD, Unter Judge of the Native Land Court, do hereby, in compliance with the duty imposed upon me by "The Native Land Laws Amendment Act, 1883," give notice that on the 23rd day of May, 1884, the title to the lands mentioned in the Schedule horein became, within the meaning of the said Act, ascertained; and, further, that dealings with the said lands will cease to be prohibited by the provisions of the said Act on the 2nd day of July, 1884. L,

SCHEDULE.

NAME by which land is known: Mangaotawhito North and Mangaotawhito South. Native Land Court District wherein situate: Povorty Bay. Area: 988 acres.

Dated this 27th day of May, 1884.

J. E. MACDONALD, Chief Judge.

Adjournment of Sitting of the Native Land Court.

Native Land Court Office,

Auckland, 20th May, 1884. N OTIOE is hereby given that John Edwin Macdonald, Esg., Chief Judge of the Nation N Esq., Chief Judge of the Native Land Court, has, by virtue of the power vested in him, ordered that the sitting of this Court at Maketu, proviously adjourned by him to the 5th day of June next, be further adjourned to the 5th day of August, 1884.

EDW. HAMMOND, Registrar.

Application for a Patent.

Patent Office,

Patent Office, Wellington, 99th May, 1884. DATENT for Improvements in Apparatus for preventing Waste of and for supplying Water in fixed quantities to any place desired, to be called "Danks's Waste-water Preventative."

THOMAS DANKS, of Christchurch, New Zealand, Engineer, THOMAS DANKS, of Onristonurch, New Zealand, Engineer, has deposited at this office a specification of the said inven-tion; and I have appointed Thursday, the 4th day of Sep-tember next, at 12 o'clock noon, at this office, to hear the said application and all objections thereto; and I require all persons having an interest in opposing the grant of such Letters Patent to leave, on or before the 20th day of August next at this office particulars in writing of their of the school next, at this office, particulars in writing of their objections to the said application, otherwise they will be precluded from urging the same.

No. 1127,

C. J. A. HASELDEN, Patent Officer. I

e

THE NEW ZEALAND GAZETTE.

[No. 73

۱

i

CONTENTS.

CONTENTS	
	PAGE
a Comptony Thurstood	976
Cloule	970
Conquit for Commons	977
	977
	971
Tudge of Assessment Count	977
Medical Superintendent	977
Members of Land Boards	977
Registrar of Marriages &c	977
	981
	SOT
1 Notice under "The Native Land Laws Amond.	1.11
	979
Solog	979
Clot enout for Taxain	
Malron for a Dead	969
	970
Manamana milas maganing 3	970
i inportanti i i i i i i i i i i i i i i i i i i	976
TAND UD INGTOD A CON NOTICE	976
Manage Manager	988
	988
	979
Authority to from b	978 979
Competence Transformed	979 977
	978
Districts ander The marinage net, 1000	970
B Transfer	970
	969
	979
member of frouse of frepresentatives elected	979
	987
Tronces to manners	979
	4, 975
a success bit inday here	977
Italiway Italiic Lecutins	982
i increation-ground brought under the tubile	
Domains Act, 1881"	974
a Supply of Arms, &c., to Matives of Western Facine	977
Bupreme Cours Huites	973
	976
I LATAIL ADVERTISEMENTS	989
VOLUNTEERS	979
	010
	He Errata Issue of New Zealand War Medal Issue of New Zealand War Medal SS Member of House of Representatives elected Meteorological Observations Meteorological Observations A- Notices to Mariners Powers delegated to Domain Boards 97 A- Queen's Birthday Levée Railway Traffic Returns Herceation-ground brought under "The Public Domains Act, 1881 " Supply of Arms, &c., to Natives of Western Pacific Supreme Court Rules Vaccination Districts. PRIVATE ADVERTISEMENTS Uncomment of the supreme Court Superment of the supreme Court Superment of the supreme Court Rules

BY, Govt. Printer, Wellington.